# PUGLIA

BICYCLE TOURING





## Bicycle touring

This guide is dedicated to those who wish to discover Puglia slowly, through places and emotions that are hidden from the senses when speeding by. Ride after ride, in the shadows of age-old oaks, monumental olive trees, and the dense Mediterranean maquis, what is revealed to the eyes of a cycling tourist is a marvelous and unexpected Puglia.

In twelve different itineraries, from Gargano to Salento, Puglia is recounted in a grand tour totaling two thousand kilometers, to be traveled by bicycle, but also on foot or horseback, via ancient paths and on untrafficked country roads. This guide can be used to put together itineraries for everyone's tastes and preferences. There is no need to be experienced cyclists. Each itinerary can be subdivided into a number of stages for week-long journeys, daily excursions, or long weekends. Between one stage and the next, you can discover culinary specialties and explore museums, villages, and e cities of art, for a journey in pursuit of culture and well-being.

Puglia is unique, but there is not just one Puglia. It changes its face with every season. The invitation is to discover it all - slowly.

Happy trails!



### **INDEX OF ITINERARIES**

Þ	Itinerary 1	
	Nature both harsh and gentle 1.1. Gargano loop (total: 233 km)	6
	1.2. From Vieste to Monte Sant'Angelo (total: 58 km)	
•	Itinerary 2 <b>Continuous ups and downs</b> From San Nicandro Garganico to Canosa di Puglia (total: 295 km)	14
•	Itinerary 3 <b>The Imperial coast</b> From Manfredonia to Bari (total: 147 km)	20
•	Itinerary 4 <b>A lunar adventure</b> 4.1. From Margherita di Savoia to Altamura (total: 115 km) 4.2. From Canosa to Gravina (total: 78 km)	26
•	Itinerary 5 <b>From the sea to the countryside</b> From Bari to Alberobello (total: 92 km)	34
•	Itinerary 6 <b>Riding to the strains of Volare</b> From Bari to Brindisi (total: 136 km)	40
•	Itinerary 7 <b>The stone of the eternal cities</b> From Altamura to Ostuni (total: 131 km)	46
•	Itinerary 8 In the heart of history From Ginosa to Grottaglie (total: 90 km)	52 
•	Itinerary 9  A leap between two seas From Ostuni to Gallipoli (total: 153 km)	58
•	Itinerary 10 <b>The wine of the Messapians</b> 10.1. From Grottaglie to Lecce (total: 97 km) 10.2. From Brindisi to Guagnano (total: 38 km) 10.3. From Manduria to Foce del Chidro (total: 13 km)	64
•	Itinerary 11  Architectures of nature From Lecce to Otranto (total: 78 km)	72 
•	Itinerary 12 <b>Sun, sea, and wind</b> Salento loop (total: 186 km)	7 <sup>8</sup>



# Itinerary 1 - Nature both harsh and gentle Rodi Garganico Vieste San Nicandro Garganico Foresta Cagnano Varano Umbra Pugnochiuso Monte Sant'Angelo San Giovanni 🗲 Mattinata San Marco In Lamis Manfredonia **FOGGIA BARLETTA TRANI ANDRIA** Itinerary 1.1 Itinerary 1.2

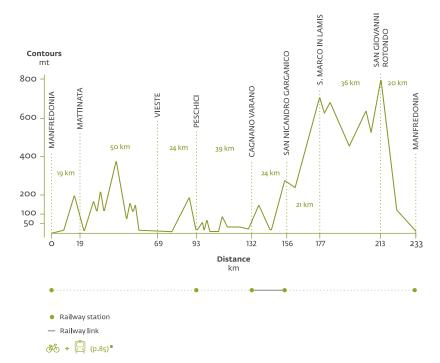
#### **GARGANO AND DAUNIA**

"The bicycle is a school that builds character, that gradually teaches us to be enough for ourselves."

Luigi Vittorio Bertarelli

Insoliti Viaggi. L'appassionante diario di un precursore







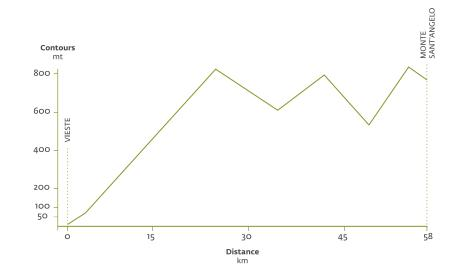


# Itinerary 1 - Nature both harsh and gentle Variant 1.2. - From Vieste to Monte Sant'Angelo

Upon reaching **Vieste**, the cycling tourist can shorten the demanding scenic **Gargano** route by about 80 km, following the torturous SP52B provincial road from sea level; but for the first 25 km it's an uphill battle to conquer the more than 800 meters of altitude to reach the region's green lung: the **Umbra Forest**, a **UNESCO World Heritage Site**. Tall beach and oak trees guide the cycling tourist heading to **Monte Sant'Angelo**.

The **Umbra Forest** is emblematic of Gargano biking, with a trail network about 54 km in length, marked by stone or wooden signs, with picnic areas and signs stating the departure and arrival locations, as well as hiking times.







#### I trabucchi

The Gargano promontory is dotted with trabucchi, old fishing machines providing shelter from a treacherous sea. Widespread along the coastline from **Vieste** to **Peschici**, some now house poetic restaurants.

- (i) Vieste +39 0884 70 88 06
- (i) Peschici +39 0884 96 49 66 Info trabucchidelgargano.org

#### Basilica of S.Giovanni Rotondo

Renzo Piano designed its layout as a golden spiral, a symbol of evolution and growth. In mathematics, the center of the spiral is unreachable, but here, by proceeding towards its center, the saint's remains may be venerated.

Info conventosantuariopadrepio.it

#### Umbra Forest

Hundreds of millions of years ago, Gargano was a forest-covered island; when it became joined to the mainland, only the **Umbra Forest** – so named either for its thick vegetation or for its Umbrian populations – remained.

Info parcogargano.it

#### **Grotto of San Michele**

In the heart of **Monte Sant'Angelo** is a sanctuary that receives thousands of pilgrims from all over the world. Recognized as a **UNESCO World Heritage Site**, it is on the Via Micaelica with Mont Saint Michel.

(i) +39 0884 56 20 62 Info santuariosanmichele.it

#### Scaldatelli

Taralli made of flour with extra-virgin olive oil, wine, and fennel seeds, originally from the province of **Foggia**, and above all the municipalities of **Manfredonia** and **Cerignola**. Perfect as a snack for a quick bite between one stage and the next!

(i) Manfredonia +39 0884 58 19 98

#### The legend of Pizzomunno

An imposing white cliff, facing one of **Vieste**'s most beautiful beaches and a symbol of the town. It is linked to the legend of the tormented love story between the young fisherman Pizzomunno and the beautiful Cristalda, torn from the depths of the sea by mermaids envious of their love.

(i) +39 0884 70 88 06


#### "Acquasala fredda"

Carosello (a local muskmelon), onion, salt, water, oil – just a few calories, and a whole lot of minerals. With a dusting of **Gargano**'s origanum vulgare and accompanied by bread from Monte, it is ideal after arduous climbs. This dish is a frugal specialty of Gargano cuisine: ask for it in the alleyways of **Monte Sant'Angelo** and you'll find yourself invited home for dinner.

(i) +39 0884 56 20 62

#### Caciocavallo Podolico

Caciocavallo Podolico is a noble cheese, and among the most aromatic. Gargano's Podolian cows produce very little milk, and only at certain times of the year. That's why this table cheese not used in cooking, and is locally marketed exclusively.



## Itinerary 2 - Continuous ups and downs



### GARGANO AND DAUNIA, IMPERIAL PUGLIA

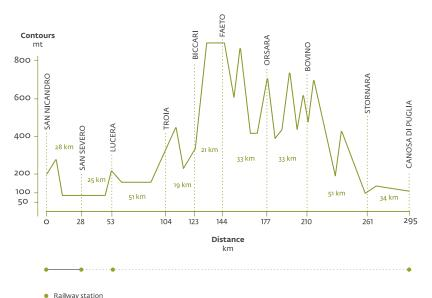
"This plowing through the air, almost feeling contact with the earth, provides the illusion of being carried away by two large, invisible wings."

**Edmondo De Amicis** 

15

La tentazione della bicicletta






— Railway link

★ + □ (p.85)\*





#### **Andrea Pazienza and MAT**

In **San Severo**, the works of cartoonist Andrea Pazienza, who recounted an entire generation through his drawings, come back to life. **Mat - Museo dell'Alto Tavoliere** is also home to *Splash!* Archivio "Andrea Pazienza", a documentation center on the renowned cartoonist from Puglia.

Info +39 0882 33 96 11

#### Monte Cornacchia

Puglia's highest peak, with its wild nature it is recognized as a "Special Area of Conservation." At its feet is **Biccari**, a Medieval village surrounded by woods in which to enjoy nature and relaxation, while sleeping in the Bubble Rooms and in the other tree houses.

#### Bovino

The age-old village of Bovino dominates the valley of the Cervaro stream, and its architecture of river stone is the work of the local master stonecutters. Blowing from the southwest is *u' Faugne*, a hot wind redolent of mint, thyme, oregano and rosemary, along with the scent of the faraway sea.

(i) +39 0881 96 64 75

#### The Roman Bridge

Once a major trading crossroads and now home to rich and enormous hypogea, **Canosa di Puglia** was linked to the province of Foggia by the Roman Bridge over the Ofanto, built between the first and second centuries AD.

(i) +39 0883 61 24 23

#### Cacc'e mmitte

This **Lucera** wine owes its name to the old custom at farmhouses of renting tubs for wine pressing by the day. They emptied the tubs ("cacce") for those who came with their own grapes to be pressed ("mmitte").

#### Il nero and il bianco

**Troia**'s grapes, with their thick, black skins, are among the most ancient in central-northern Puglia, and give the wine that intense ruby color that can make it "black" in appearance.

The white is that of the Apulian Romanesque Cathedral of Troia, whose eleven-spoked rose window captures the highest ray of sun during the summer solstice.

(i) +39 0881 97 00 20

#### Franco-Provençal

Rising on the upper Celone valley, **Celle di San Vito** is Puglia's smallest municipality and also the least populous; along with **Faeto** it is the only one in central-southern Italy where the Franco-Provençal language is still spoken. In 1999, this linguistic minority was officially recognized by the Italian State.

#### Bella di Cerignola

The world's largest table olive, it has very ancient origins, and in 2000 "La Bella della Daunia DOP" obtained EU registration. It is excellent in the Apulian aperitif.



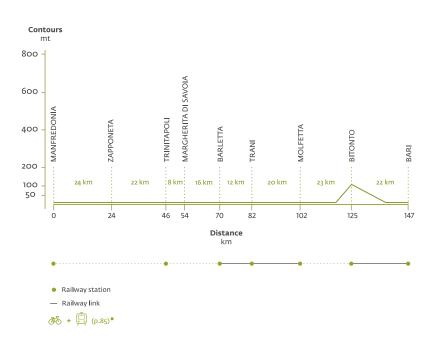
# *Itinerary 3 - The Imperial coast* Manfredonia Siponto Zapponeta Margherita Di Savoia Trinitapoli 🖊 **ANDRIA** TRANI Molfetta Giovinazzo Bitonto BARI

## GARGANO AND DAUNIA, IMPERIAL PUGLIA, BARI AND THE COAST


"Flying like a bird: that's the dream; speeding away on your bicycle: that's the pleasure. We become young again. We become poets."

Alfredo Oriani









#### Tresoldi's Basilica

In **Siponto**, contemporary art reconstructs time. Alongside the beautiful Basilica of Santa Maria Maggiore stands an astonishing, wire-mesh installation by the artist Edoardo Tresoldi. The evanescent artwork reconstructs the original values of the ancient Early Christian Basilica.

#### The city of the Challenge

**Barletta**, Gateway to the East for pilgrims and soldiers alike, rises on the Via Francigena. Scene of the famous duel referred to as the "Challenge," the legends of Templars and emperors echo within its Castle's walls. The painter De Nittis, to whom a painting gallery is dedicated, was born here

(i) +39 0883 33 13 31

#### The Cathedral on the sea

The **Trani** Cathedral is one of the most beautiful specimens of Apulian Romanesque architecture. Also special is its position on a promontory overlooking the sea.

(i) +39 375 55 75 405

#### Bari and the old city

One can lose one self on the streets of Bari Vecchia, amid the scents of old ovens and hung laundry. A visit along the seafront, passing by way of Teatro Margherita, Teatro Petruzzelli, and the Corso to Teatro Piccinni, is a must. The flavors of Bari conquer the senses with panzerotto with turnip greens and handmade orecchiette.

(i) +39 080 52 42 244

#### The Manfredonia seafront

A long ride by the sea, extending more than 20 km to the south.

Manfredonia is home to the Carnevale Dauno, with the Siponto mask named Ze' Peppe, whose puppet is burnt at the end of the festival to symbolize the ills that are going away.

(i) +39 0884 58 19 98

#### La Chianca Dolmen

So named from the term in Bisceglie dialect ("chienghe") meaning "slab of stone or lava," the **Bisceglie** Dolmen is an important megalithic monument dating to the Bronze Age, and declared by UNESCO as a Monument bearing witness to a Culture of Peace for Humankind.

(i) +39 080 39 68 554

#### The fishing center

The Molfetta light house is one of the Adriatic's oldest, and its port, populated by fishing vessels, reflects an important fishing sector and the seafaring religiosity that permeates the city. A stroll down the seafront provides an occasion to sample an excellent zuppa di pesce.

(i) +39 080 33 40 519 +39 348 41 13 699



## Itinerary 4 - A lunar adventure Margherita di Savoia San Ferdinando di Puglia BARLETTA **ANDRIA TRANI** Canosa di Puglia Montegrosso Punta di Bosco Spirito **BARI** Minervino Murge Castel del Monte San Magno Citulo Spinazzola Masseria Poggiorsini Altamura Gravina di Puglia Matera Itinerary 4.1 Itinerary 4.2

## IMPERIAL PUGLIA, MAGNA GRECIA, MURGIA AND THE GRAVINE

"You who pester the doctor and fatten the druggist: go cycling with your children. A month later, you'll be digesting raw onions."

> **Olindo Guerrini** In bicicletta





₫ + ☐ (p.85)°

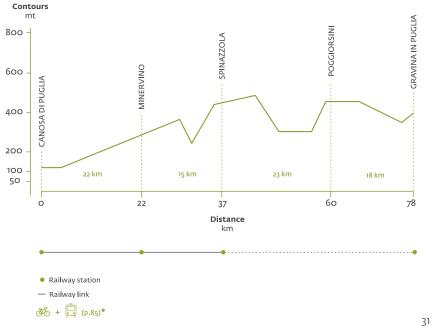




## Itinerary 4 - A lunar adventure Variant 4.2. - From Canosa di Puglia to Gravina in Puglia

Along this itinerary, at **Canosa di Puglia**, the cycling tourist has two possibilities: tackling the Murge highlands from the eastern side, or from the west. The length and difficulty are virtually the same. The side bordering on Basilicata territory, in the rural periphery of Puglia, offers the possibility of admiring from up close the splendid villages of **Minervino Murge** ("Puglia's balcony"), **Spinazzola**, and **Poggiorsini**.





30





#### The salt marshes

Twenty kilometers long and 5 km wide, the **Margherita di Savoia** salt marshes are among Europe's largest, and number-two in the world. they have been a protected natural area since 1977.

(i) +39 0883 65 40 12 Info salinamargheritadisavoia.it

#### **Alta Murgia National Park**

The Park rises from the coast of **Barletta** towards the Murge highland, at the border between Puglia and Basilicata. Landscapes made virtually lunar by the action of karst are home to more than 1,500 species of plants and small predators: ideal for an excursion by mountain bike and families.

(i) +39 0883 33 13 31 Info parcoaltamurgia.gov

#### Castel del Monte

#### A UNESCO World Heritage Site,

it conserves a mysterious octagonal form that, seen from above, is reminiscent of the crown of Stupor Mundi, the appellation of Frederick II of Swabia. The castle holds curiosities and mythological creatures sculpted into the stone.

Info casteldelmonte.beniculturali.it

#### Altamura and the Medieval village

Inside Alta Murgia National Park, enveloped by megalithic walls, **Altamura** is one of the Authentic Villages of Italy (Borghi Autentici d'Italia). It is also the scene of Federicus, the Medieval recreation in honor of Frederick II of Swabia, which involves the whole town.

Info federicus.it

#### **Cittàslow**

**Gravina in Puglia** belongs to a network of municipalities that are committed to improving the quality of life of inhabitants and visitors, through the Slow Food network. Don't miss a visit to the aqueduct bridge that links the historic center with the Botromagno hill.

#### Puglia's "balcony"

Minervino Murge is a village of Imperial Puglia in the heart of Alta Murgia National Park. Its natural face overlooking the harsh Murgia is a splendid landscape in all seasons, memorable when tinged with red by flowering poppies in the springtime.

#### Altamura bread

A visit to one of **Altamura**'s ovens is a must, for a snack of word-famous PDO bread made with flour from the durum wheat raised in the Murgia territories. The bread here, homemade and baked in public ovens, is a symbol of community tradition.

#### Fried lampascioni

Resembling onions, these wild bulbs grow spontaneously in the territory of Murgia and Bari. Recognized as a Traditional Italian Agrifood Product, when fried they provide all the flavor of Puglia.



# Itinerary 5 - From the sea to the countryside S.Giorgio Torre A Mare **BARI** Noicattaro Rutigliano Conversano Turi e Castellana Putignano Alberobello **TARANTO**

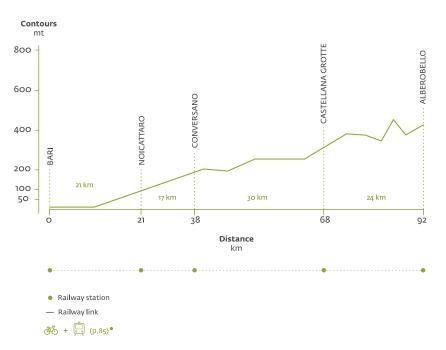
### BARI AND THE COAST, VALLE D'ITRIA AND MURGIA DEI TRULLI

"Thanks to the bicycle, humankind has discovered a new freedom: everyone can move fast under his or her own power."

Giorgio Caponetti

Quando l'automobile uccise la cavalleria





34////



#### **CASTELLANA CAVES**



Italy's – and Europe's – most important speleological complex. A fascinating natural architecture of stalactites and stalagmites reminiscent of human figures, with canyons and unique colors, extends for approximately 3 km, at a depth of 70 meters. Don't miss *Hell in the Cave*, an air show inspired by the Circles of Hell in Dante's Divine Comedy.

(i) +39 389 06 21 562 Info grottedicastellana.it

#### **ALBEROBELLO - THE CAPITALE OF THE TRULLI**



A visit to the streets of **Alberobello, a UNESCO World Heritage Site**, is a timeless journey between history and ritual. Typical limestone dwellings, the trulli bear witness to the extraordinary dry stone construction dating to the 15th century, when the Counts of Conversano imposed it upon the peasants to avoid the royal tax levied by the Kingdom of Naples on the birth of urban agglomerates. The pinnacle is decorated with esoteric, propitiatory, or religious motifs, symbolizing a past in which rituals and beliefs were part of the people's daily lives.

#### The remains of St. Nicholas

Once known as the "marina" of Triggiano, **Baia San Giorgio** was a fishing village. A small chapel of St. Nicholas stands in memory of the three ships from Bari which, in 1807, after smuggling the Saint's remains from Myra, stopped here before their arrival in Bari.

#### The whistles of Rutigliano

To this day, Rutigliano's potters work red clay to make kitchen utensils, tools, but also the famous "ear-splitting toys" for children, with zoomorphic depictions of a propitiatory nature, like the famous rooster-shaped whistle.

#### The "Railway" Cherries

**Conversano** and **Turi**, two small yet enormous treasures, offer pleasant excursions through the alleyways to the castle, with its characteristic cylindrical tower. All is embraced by a landscape of olive groves, almond, and cherry orchards that also produce the exquisite "railway" cherries.

#### Farinella

Rising in the heart of the Murgia is Putignano, home to the famed Carnival that is among the most ancient in Italy. The festival's official mask is Farinella, whose name is inspired by the dish that symbolizes local cuisine: a grinding of toasted barley and chickpeas.

(i) +39 080 40 56 555 Info carnevalediputignano.it



## Itinerary 6 - Riding to the strains of Volare



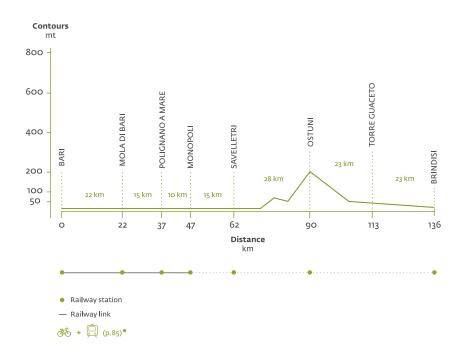
**TARANTO** 

## BARI AND THE COAST, VALLE D'ITRIA AND MURGIA DEI TRULLI, SALENTO

"Every time I see an adult on a bicycle, I no longer despair for the future of the human race."

**Herbert George Wells** 





40





#### The "unique" city

**Monopoli** owes its name to the Greek roots *monos* and *polis*: the "unique city." Suddenly appearing amid flowery balconies and ancient churches are the colorful skiffs in the marina and the imposing turret of the Castle of Charles V.

(i) +39 080 41 40 264

#### Polignano a Mare

Domenico Modugno sang the unforgettable "Volare", and the statue on the cliff commemorates him. From here we can enjoy a breathtaking view over the blue sea and the town perched on the cliffs. Don't dare leave before enjoying a gelato, a special coffee with lemon rind and amaretto, and a dip in one of the coves to the north of the city.

(i) +39 080 42 52 336

#### **Egnatia Archaeological Park**

Lined by age-old olive trees and just a stone's throw from an enchanting sea, **Egnatia** is the largest specimen of a city from the age of Ancient Rome and Late Antiquity in Puglia.

## Info egnazia.eu

#### The fortified city

An ancient crossroads of peoples and cultures, **Brindisi** is a whole world to be discovered, with its natural harbor, its Roman ruins, its fortresses overlooking the sea, and its Medieval churches. Don't miss the Aragonese Castle on the Island of Sant'Andrea, and the Swabian Castle built by Frederick II.

(i) +39 0831 22 97 84

#### The seafaring tradition

With a fishing fleet counting more than 100 vessels, **Mola di Bari** is the number-two seafaring commune in the province of Bari, and among the most important on the Adriatic. In July, a visit to the Octopus Festival presents an opportunity to savor the recipes of the seafaring tradition.

#### **Capitolo**

Stretches of sand, crystal-clear water, sea bottoms to be explored, and guaranteed fun. The southern coastline of **Monopoli** is home to the most exclusive private beaches. Stopping for a dip in the water is a can't-miss pleasure – especially for the youngest cycling tourists!

#### The sea urchins of Savelletri

For those who love sea urchins, a visit to **Savelletri** cannot be missed. A small fishing village not far from Fasano, it is famed for its restaurants that serve up all the flavor of the Mediterranean. This window onto the sea and onto history is just a stone's throw from the Egnazia Archaeological Park.

(i) +39 080 43 94 182

## The Regina tomato from Torre Canne

A local variety of canning tomato with a crown-shaped stalk, the Regina tomato is raised in the upper Salento between **Fasano** and **Ostuni**, and in the brackish coastal terrains of the **Parco delle Dune Costiere National Park**.

(i) Fasano +39 080 43 94 182

(i) Ostuni +39 083 13 39 627



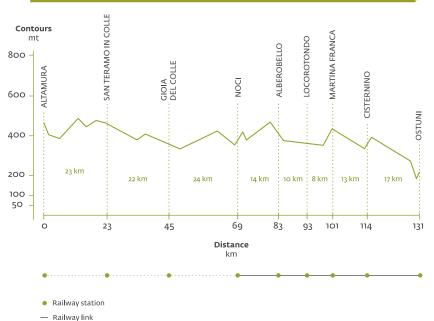
## Itinerary 7 - The stone of the eternal cities



## MAGNA GRECIA, MURGIA AND GRAVINE, VALLE D'ITRIA AND MURGIA DEI TRULLI.

"The miracle of cycling makes the city become, once again, a land of adventure, or at least of travel."

## Marc Augè Il bello della bicicletta



₫ħ + ☐ (p.85)°





#### The white city

From atop its three hills, when visiting **Ostuni** we enjoy an unforgettable view. No less forgettable is the sparkling white of its houses, a color chosen – so the story goes – for defensive purposes to blind enemies, or to avoid the famine and plagues during periods of drought in the 19th century.

(i) +39 0831 33 96 27

#### Cloisters and gnostre

On the southern Murgia hill, **Noci** is a jewel surrounded by fields of walnut and oak. The heart of the town is dotted with "gnostre," from the Latin *claustrum* (lock) – age-old alleyways enclosed between the dwellings, creating spaces not unlike cloisters.

#### U curdunne

Ironically, the seafront is the scenic road from which to admire the overlooking face and its "cummerse" (overhanging roofs typical of the place). Every year, **Locorotondo**, among Italy's most beautiful villages, along with Cisternino, hosts the prestigious LOCUS and VIVA music festivals.

Info locusfestival.it; vivafestival.it

#### Martina França

On the eastern hills of the Murgia, equidistant from the Ionian and Adriatic coasts, rises **Martina Franca**, whose rural, agricultural soul coexists with a crucible of art and culture. Here, the landscape is drawn by trulli, expanses of olive groves, and age-old white huts.

(i) +39 080 41 16 554

#### PRIMITIVO WINE IN GIOIA DEL COLLE



Intensely red in color and beguiling in flavor, Primitivo wine was probably introduced to Puglia by the Benedictines, who here found the right conditions for cultivating the grape. It originates from the central area of Puglia, the **Murgia**.





As we descend from the Murgia and enter the Itria Valley, the wonders before our eyes make way for an explosion of flavors for our palates: from the "fior di latte" mozzarella of **Gioia del Colle**, excellent both fresh and in myriad local preparations, to the bombette of **Cisternino**, round rolls of pork capocollo filled mainly with pancetta and caciocavallo podolico or canestrato cheese, along with other condiments. Renowned for providing the labor for processing cured meats, **Martina Franca** is home to its own *Capocollo*, marinated in vincotto and with local herbs and spices.

## Itinerary 8 - In the heart of history

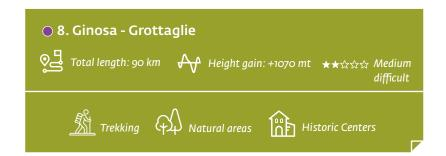


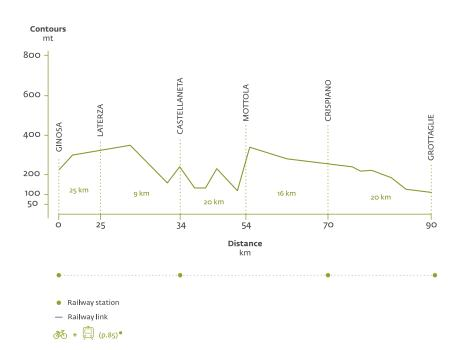
## MAGNA GRECIA, MURGIA AND GRAVINE

"I think bicycling has done more to emancipate women than anything else in the world."


**Annie Londonderry** 

Ciò che conta è la bicicletta, Robert Penn









#### Ginosa

At the boundary between Puglia and Basilicata, Ginosa is a Medieval village dug into the rock of the tuff-stone slopes of the gorge. **Ginosa**'s gorge forms a horseshoe around the entire inhabited area, like a small canyon, charming for strolls and excursions.

(i) + 39 099 82 90 332

#### Maiolica

**Laterza** has, since the most remote times, been an original center of ceramic activity. Maiolica production differs for the elegant applications of color, chiefly turquoise on white enamel, with sober touches of yellow and green.

(i) +39 099 82 96 793 Info +39 333 57 26 138

#### The city of legend

The legend is Rodolfo Valentino, a young, handsome, and charismatic Italian who left **Castellaneta**, in the province of Taranto, for America, to break into the film business. In his home town with one side on the gorge and other extending towards the sea, a stop at Museo Rodolfo Valentino is one of the things to

(i) +39 334 28 44 098

#### The bridge in the gorge

A unique charm, the limestone former railway bridge in **Palagianello** dates to 1927. It can be crossed on foot or by bike, offering a breathtaking journey amid gorges, archaeological areas, historic farmhouses, and rupestrian churches.

#### The Land of the Gorges

The gorges referred to as "gravine" are deep ravines carved over time by now non-existent rivers. This Regional Natural Park is a regional natural protected area, boasting rich plant and animal biodiversity, ideal for nature lovers and trekking.

#### The 100 farmhouses

Recognized as a "Unique Feature" of the Region of Puglia, the rural landscape around **Crispiano** is reminiscent of Magna Graecia, and is rich with aristocratic palazzi, towers, trulli with stables, underground olive presses, and frescoed churches: a history of lords and peasants to be walked through and astonished by.

(i) +39 335 82 02 970

#### The city of Ceramics

At the southern end of the Murgia of the trulli, **Grottaglie** is home to a neighborhood of expert ceramics workers who have dug kilns and workshops into the rock of underground environments used in the past as olive presses. Walking amid the workshops is a unique experience of shapes, history, and artisanal skill. One of the main products, which may be admired on the balconies of the aristocratic palazzi, is the Pumo, from the Latin *pomum* ("fruit"), a symbol of prosperity and fecundity.

(i) +39 099 56 23 866



# Itinerary 9 - A leap between two seas

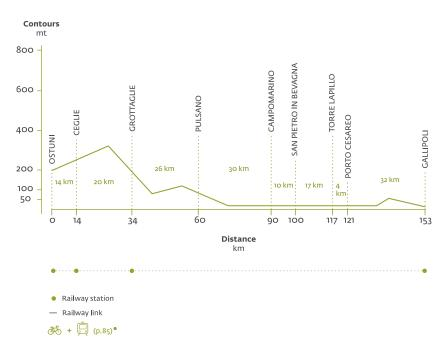


## VALLE D'ITRIA AND MURGIA DEI TRULLI, MAGNA GRECIA, MURGIA AND GRAVINE, SALENTO

"A city tailored to the cyclist is by no means an unattainable utopia."

Giammarco Ercole Andare in bici





58



tinerary 9

# A LEAP BETWEEN TWO SEAS

From the Adriatic to the Ionian, for an exciting coast-to-coast journey. Beaches, towers, and protected natural areas; dawn on one side, and sunset on the other. The itinerary starts from Ostuni, with its cluster of white houses, set one atop the other. From here, we pedal towards Castello di **Ceglie Messapica**, capital of Apulian wine and food, and then **Grottaglie**, the outpost between the **Murgia** and **Salento**. Magical atmospheres, rich with stories. We head once more towards the sea, traversing the towns of the Taranto-area Murgia: silent ascents on scenic hills. Upon reaching the coast near the Saturo archaeological park, the itinerary becomes simple and suited for all skill levels. Following the Ionian-Taranto coastline, we encounter some of Puglia's most beautiful seaside localities.

The cycling tourist encounters a succession of prevalently sandy beaches with shallow, crystal-clear water, including **Torre Lapillo**, one of the most spectacular, and to **Porto Cesareo**, one of the most popular. After a breath of oxygen in the **Natural Area of Porto Selvaggio**, the alluring coast-to-coast ride, from the Adriatic to the Ionian, ends inside the walls surrounding the splendid **Gallipoli**.



#### **Torre Lapillo**

Emerald-green water and ultrafine white sand: the **Torre Lapillo** beach in Porto Cesareo is a world to be discovered. Its majestic lookout tower is among the old bulwarks built by Charles V to defend the Apulian coastline from Saracen raids.

#### Marine Protected Area

The **Porto Cesareo** Marine Protected Area is ideal for snorkeling and diving among the corals, veritable underwater prairies. The pioneering biologist Pietro Parenzan, discovering a large concentration of diverse marine habitats, founded **Museo di Biologia Marina** here.

Info ampportocesareo.it

#### The oasis of Puglia

A dense forest of pine, a cliff looking out over the blue, and the scented Mediterranean maquis, all framed by the Ionian sea: this is Parco Naturale Porto Selvaggio e Palude del Capitano, an oasis of beauty and tranquility, perfect for families and nature lovers.

(i) +39 0833 83 69 28

#### The pearl of the Ionian

Perched on an island, the ageold village of **Gallipoli** is linked to the mainland by a masonry bridge. The Angevin-Aragonese Castle, the Cathedral, the Greek fountain, and the beaches are just some of the reasons that make the place worth a visit.

(i) +39 0833 26 25 29

#### The Cegliese almond

Ceglie Messapica is a town in the southeastern Murge, "A' terra mea bone" ("my good earth") in the verses of Pietro Gatti. This is the birthplace of the Cegliese biscuit, based on toasted native almonds, with sour cherry preserves, cherries, and quince or grapes, depending on local varieties.

(i) +39 083 13 71 003

#### The Taranto mussel

A visit to the beautiful city of **Taranto** presents the opportunity to savor the queen of the sea: the mussel. The Taranto mussel is particularly tasty because it grows where the salty waters of the Mar Piccolo bay continuously mix with the freshwater currents called "Citri."


(i) +39 334 28 44 098

#### The Ionian-Taranto coastline

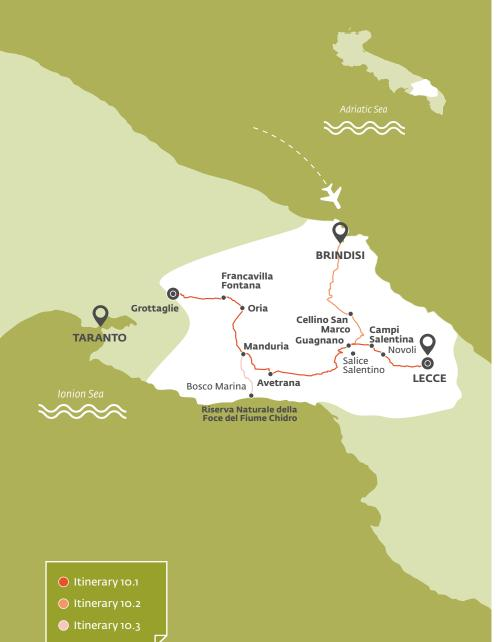
The Ionian-Taranto coastline is a tongue of sandy beaches and rocky cliffs, punctuated by the Mediterranean maquis and its scents. Just one example is **Campomarino di Maruggio**, one of the upper Salento's most beautiful beaches, with crystal-clear water, the ancient tower, and the old harbor.

#### San Pietro in Bevagna, a sea legend

History attributes its name to the Apostle Peter who shipwrecked on these beaches in a storm while traveling by sea. This stretch of white-sand beach, low cliffs and clear waters is perfect for families and children.



## Itinerary 10 - The wine of the Messapians

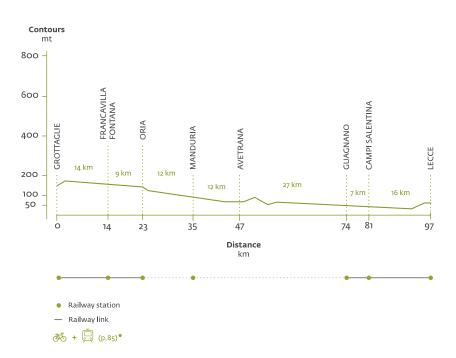


# MAGNA GRECIA, MURGIA AND GRAVINE, SALENTO

"Walking's not for me. I go better by bike. [...]
I often biked, which gave me balance,
the desire to get things done, and will."

Margherita Hack






65





## Itinerary 10 - The wine of the Messapians Variant 10.2. - From Brindisi to Guagnano

This variant allows us to discover the marvelous vineyards between **Brindisi** and **Guagnano**, and to connect the cities of **Brindisi** and **Lecce**. Along the way, we pedal down the streets of **Cellino San Marco**, the town of the well-known singer Albano Carrisi.



# Itinerary 10 - The wine of the Messapians Variant 10.3. - From Manduria to the Mouth of the Chidro River

Barely 13 km allow the cycling tourist to link the tenth and ninth itineraries. From **Manduria**, a razor-thin strip of asphalt wends its way amid the vineyards to conquer the sea near the **Nature Reserve of the mouth of the Chidro River**.





## The Castle

Walking through the streets of Francavilla Fontana, we cannot help but notice the majestic crenelated Castle, a fort built to "defend the city against any siege." Today, it is home to MAFF, the city's Archaeological Museum.

(i) + 39 0831 81 12 62

#### Oria

On the slopes of the upper Salento, Oria is immersed in the splendor of the court of Frederick II, with its alleyways and staircases that, from the historic center, provide the backdrop for the Castle quarter. Honored by the Touring Club with its Bandiera Arancione, it is a town of excellence in the hinterland.

## The baroque

Set at the feet of the Salento highland, **Lecce** is characterized by noble palazzi, for a set-piece rich in ornament and architecture. From Lecce Baroque to the art of papier-mâché, the streets of the historic center are full of history and of painstaking handicrafts.

(i) +39 0832 24 65 17 +39 0832 24 20 99

#### **Chidro River**

The Chidro is an underground river of very cool water flowing into the warm Ionian sea. It may be reached by bike, by car, or on foot from the beach of **San Pietro** in **Bevagna**. It is linked to many legends connected with St. Peter coming ashore there.

## Primitivo and Negramaro

Manduria is the land of Primitivo di Manduria, a DOC wine whose grape variety, it is told, was brought to Puglia by the Greeks. Guagnano is a DOC production center of Salice Salentino, a wine of the Negroamaro variety whose name, derived from the adjective "black" in both Latin and Greek, indicates its characteristic color.

## "La Fòcara"

Devotion and spectacle go hand in hand in the "Fòcara" – the "fire of good" – in **Novoli**, the city of fire and wine. This bonfire, the largest in the Mediterranean, is a sky-high architecture of bundles of vine shoots assembled masterfully and in accordance with tradition, set ablaze on the evening of 16 January, the eve of the feast of St. Anthony the Great.


Info focara.it

## Lecce's coffee

Ordering a coffee in Salento means bringing together almond milk and the Arabian tradition of coffee. This is the special Salento iced coffee: an exaltation of sweet and bitter in a fresh embrace: energy-packed for a day of biking.

#### "Ricotta 'scante"

Referred to as "strong ricotta" in standard Italian for its burning flavor, "ricotta 'scante" is a spreadable cheese obtained from the whey of cow or goat milk. To be used to flavor sauces dressing fresh pasta, it triumphs as a filling for fried panzerotti.



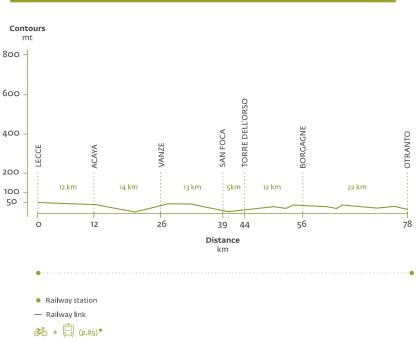
# **Itinerary 11 - Architectures of nature BRINDISI** Acquarica di Lecce Torre dell'Orso loca Vecchia Borgagne Laghi Alimini Otranto

## **SALENTO**

"Equipped with this tool, man outstrips the efficiency of not only all machines but all other animals as well."

> **Ivan Illich** Elogio della Bicicletta





73





## The "Grotto of Poetry"

About twenty km from **Otranto** there is a structure eroded by the sea, rich with votive inscriptions that make it a library in the Adriatic. It is a place of great archaeological and natural charm, in which we can literally bathe in history.

#### Le Cesine

A short distance from **San Cataldo**, known as the beach preferred by Lecco's citizens, we come across the natural oasis of **Le Cesine**, where we can admire the sight of rare, spontaneous orchids, and of herons and mallards in flight. Le Cesine is in fact a WWF oasis that, sited along the one of the main migratory routes, provides a home for aquatic birds.

#### Alimini

Between **Torre Sant'Andrea** and **Otranto**, the beach of Alimini, with its dunes of ultrafine sand, its transparent sea, and its shallow bottoms, is ideal for the youngest visitors. But the long stretch of coastline open to all the winds is a real paradise for surfers, too.

## The Castle of Otranto

Built by Ferdinand I of Aragon in 1491, it is pentagonal in shape, with three towers. Now home to events and shows, it hosted Carmelo Bene's *Lectura Dantis* in 2001, and lent its name to history's first Gothic novel, written by Horace Walpole in 1764.

(i) +39 0836 80 14 36

## The faraglioni of Sant'Andrea

A short distance from **Lecce** and **Otranto**, among the tourism destinations of **Torre dell'Orso** and **Baia dei Turchi**, is **Torre Sant'Andrea**, an ancient fishing village with a 16th century defensive tower from which it takes its name. The faraglioni are natural sculptures that water has shaped out of white rock. The most evocative of all is called Arco degli innamorati: the "lovers' arch."

## Ciceri and tria


Pasta e ceci, Salento style. *Tria* is the fresh, handmade pasta, made with semolina flour, part boiled and part fried. The chickpeas, softened by several hours of soaking, and are then cooked with bay leaf and a variety of vegetables. After kilometers in the saddle, it is a meal to be digested at leisure.

## The pajare

These rural constructions typical of the Salento countryside are made using the dry stone technique. They were once used by farmers as beds to find some rest after a day's work, or to provide shelter from sudden storms.

#### **Pasticciotto**

One day, the Salento pastry chef Andrea Ascalone decided to blend the batter and custard left over from a cake, to make a smaller one. He offered the resulting mess – a"pasticcio" – to a passer-by, who actually liked it. Thus the celebrated pasticciotto was born.



## Itinerary 12 - Sun, sea and wind



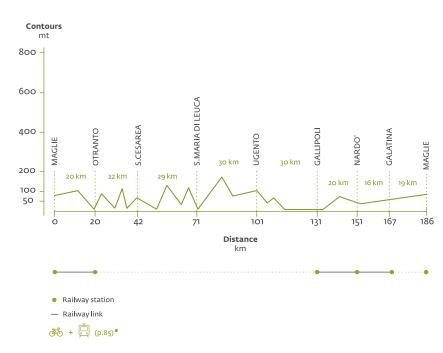
## **SALENTO**

"The likableness of the bicycle comes from the fact that no invasion has ever been made on bicycle."

**Didier Tronchet** 

Piccolo Trattato di Ciclosofia





-0







#### The red lake

A stone's throw from Otranto, the **bauxite quarries**, once used for aluminum extraction, can now be admired in the play of red dunes towering over a red lake arising from the phreatic zone that came into being after the quarries were decommissioned.

(i) +39 083 68 01 436

#### Nardò

In the streets of the historic center of Nardò, a small gem of Baroque art, the story is told of the barber Luigi Stifani who, starting in the 1930s, played the violin for "tarantate," women bitten by poisonous spiders and forced to dance until exhaustion.

(i) +39 0833 83 69 28

## La Notte della Taranta

In the heart of Grecia Salentina, where Griko, the ancient language of Greek origin, is still spoken, rises Melpignano. Every summer, the small village welcomes the concert of La Notte della Taranta, a great festival with infectious rhythms and frenzied dancing connected to traditional stories.

Info lanottedellataranta.it

## Dry stone walls

Dry stone walls are an ancient, stubborn and patient art, in harmony with natural equilibria. With no added mortar or cement, they allow water in, and divide plots of land among the olive trees. The art of dry stone walling is now recognized by **UNESCO**.





Worth a visit are **Parco Naturale Regionale Costa Otranto**, created by the desire to safeguard a truly unique natural heritage; the **coastal towers of Gallipoli** set into the sea of Gallipoli, some of which may be visited; the small Salento fjord near Santa Maria di Leuca, called **Ciolo**, offering views overlooking the sea; the monumental waterfall fountain of Santa Maria di Leuca, with its stairway and Roman column, the terminus of the Apulian Aqueduct; and **Punta Meliso**, the point where the Ionian and the Adriatic meet. We continue on towards Corigliano d'Otranto, called the "talking town" of Salentine Greece for its windows with writings and epigrams, as well as Italy's first philosophical garden, Giardino di Sophia, to stroll amid the thoughts of philosophers from every age; and Maglie, also called "Burago del Sa**lento**" for its renowned industry of "needlepoint" ("punta d'ago") lacework and embroidery. Porto Badisco, a beach destination on the Adriatic, was the spot of Aeneas's first landing described by Virgil in the Aeneid; it presents findings of menhirs – monolithic megaliths from the Neolithic age. And lastly, there is Galatina, linked to the cult of Santu Paulu, remembered to the rhythm of the "pizzica" folk dancing that gave a local man the ability to heal tarantula bites in exchange for hospitality.



## **Getting around in Puglia**

## Railway links

Trenitalia

trenitalia.com

Ferrovie del Gargano

ferroviedelgargano.com

Ferrovie del Nord Barese

ferrovienordbarese.it

Ferrovie del Sud Est

fseonline.it

## **Airports**

Airports of Puglia: aeroportidipuglia.it





+ Bike + Train

The bicycle transport service is governed by the regulations of the individual railway service operators. See the sites of reference for details on the transport conditions established for the various train lines and types of trains.

## Ports

The Port System Authority of the Southern Adriatic Sea adspmam.it

The Port System Authority of the Ionian Sea port.taranto.it

## Links to the Tremiti Islands

By helicopter from Foggia to Vieste alidaunia.it/it/orari

By boat and hydrojet from Vieste, Rodi Garganico, Capojale, Termoli navitremiti.com

From Termoli

navlib.it/ita/linee/

The list of transport companies is not comprehensive and may be subject to change. Travelers are asked to verify travel information before departure by contacting their transport companies.

## **Cycle routes**

The 12 itineraries presented in this quide intersect in a number of points with the regional cycling network " being established, whose backbones are identified in the regional sections of the national (BicItalia) and European (EuroVelo) cycle routes in accordance with the provisions of the 2015-2019 Implementation Plan of the Regional Transport Plan (Regional Law no. 16/2008). In particular, the proposed itineraries encounter: Ciclovia Adriatica, Ciclovia dei Borboni, Ciclovia degli Appennini (with the Gargano and Ciclovia dell'Acquedotto Pugliese variants), Ciclovia dei tre Mari, and Ciclovia dei Pellegrini.

ASSET, Agenzia Regionale Strategica per la Sviluppo Ecosostenibile del Territorio (strategic regional agency for the ecologically sustainable development of the territory) promotes sports locations in Puglia, such as walks, trails, open-air gyms, and cycle routes. Consult maps online and download itineraries in KML format from ASSET's website: asset.regione.puglia.it

## **Index of places**

A Acaya p. 71-75; Alberobello p. 35-37-38-47-49; Alimini, Laghi p. 75-76; Altamura p. 27-29-32-33-47-49; Apricena p. 17; Ascoli satriano p. 17; Alberobello p. 33-34-38; Avetrana p. 65-67; B Baia dei Turchi p. 77; Bari p. 21-23-24-35-37-41-43; Barletta p. 21-24-32; Biccari p. 15-17-18; Bisceglie p. 23-25; Bitonto p. 21-23; Borgagne p. 73-75; Bovino p. 15-17-18; Brindisi p. 41-43-44-68; C Cagnano Varano p. 7; Campi salentina p. 65-67; Campomarino di Maruggio p. 59-63; Canosa di Puglia p. 15-17-18-27-30-31; Capitolo p. 45; Castel del Monte p. 27-29-32-35; Castellaneta p. 53-55-56; Castrignano p. 81; Cave di Bauxite p. 82; Ceglie Messapica p. 59-61-63; Celle San Vito p. 17-18; Cellino san Marco p. 68; Cerignola p. 13-18; Ciolo p. 83; Cisternino p. 47-49-50-51; Conversano p. 35-37-39; Corigliano d'Otranto p. 83; Cornacchia, Monte p. 17; Crispiano p. 53-55-57; D Dauni, Monti p. 17; Deliceto p. 17; E Egnazia, Parco Archeologico p. 44-45; F Faeto p. 15-17-18; Fasano p. 45; Foce del Chidro, Riserva Naturale p. 69-70; Foggia p. 9-13; Foresta Umbra p. 10-12; Francavilla Fontana p. 65-67-70; G Galatina p. 79-81-83; Gallipoli p. 59-61-62-79-81-83; Ginosa p. 53-55-56; Gioia del Colle p. 47-49-51; Giovinazzo p. 23; Giurdignano p. 81; Gravina in Puglia p. 27-29-30-31-33; Grottaglie p. 53-55-57-59-61-65-67; Grotta della Poesia p. 75-76; Grotte di Castellana p. 37-38; Guagnano p. 65-67-68-71; L Laterza p. 53-55-56; Le Cesine, Riserva Naturale dello Stato p. 75-76; Lecce p. 65-67-68-70-73-75-77; Locorotondo p. 47-49-50; Lucera p. 15-17-18; M Maglie p. 79-81-83; Manduria p. 65-67-69-71; Manfredonia p. 9-7-13-21-25; Margherita di Savoia p. 21-23-27-29-32; Martina Franca p. 47-49-50-51; Mattinata p. 7-9; Melpignano p. 82; Minervino Murgie p. 30-31-33; Muro Leccese p. 81; Mola di Bari p. 41-43-45; Molfetta p. 21-23-25; Monopoli p. 41-43-44-45; Monte Sant'Angelo p. 9-10-11-12-13; Mottola p. 53; N Nardò p. 79-81-82; Noci p. 47-49-50; Noicattaro p. 35; Novoli p. 71; O Ofanto, fiume p. 17-18; Oria p. 65-67-70; Orsara p. 15; Ostuni p. 41-43-45-47-49-50-59; Otranto p. 73-75-76-77-79-81-82; P Palagianello p.55-56; Parco della Terra delle Gravine p. 55-57; Parco delle Dune Costiere p.45; Parco Naturale Regionale Costa Otranto p. 83; Parco Naturale Porto Selvaggio e Palude del Capitano p.62; Parco Nazionale dell'Alta Murgia p.29-33; Patù p. 81; Peschici p. 7-9-12; Poggiorsini p. 30-31; Polignano a Mare p. 41-43-44; Porto Badisco p. 81-83; Porto Cesareo p. 59-61-62; Porto Selvaggio, Area Naturale p. 61; Pulsano p. 59; Punta Meliso p. 83; Punta Palascia p. 81; Putignano p. 37-39; R Roca Vecchia p. 75; Rodi Garganico p. 9; Rutigliano p. 37-39; S Saline p. 32; San Cataldo p. 76; San Foca p. 73-75; San Giorgio, Baia p. 39; San Giovanni Rotondo p. 7-9-12; San Marco in Lamis p. 7-9; San Nicandro Garganico p. 7-15; San Pietro in Bevagna p. 59-63-70; San Severo p. 15-18; Sant'Andrea, Faraglioni p. 75-77; Santa Cesarea p. 79; Santa Maria di Leuca p. 79-81-83; Santeramo in Colle p. 47-49; Saturo, Parco Archeologico p. 61; Savelletri p. 41-45; Siponto p. 23-24; Spinazzola p. 30-31; Stornara p. 15; T Taranto p. 55-56-63; Torre Canne p. 45; Torre Guaceto p. 41; Torre Lapillo p. 59-61-62; Torre dell'Orso p. 73-75-77; Torre Sant'Andrea p. 76-77; Trani p. 21-23-24; Tremiti, Isole p. 9; Trinitapoli p. 21; Troia p. 15-17-18; Turi p. 39; U Ugento p. 79; V Valle d'Itria p. 49; Vanze p. 73; Varano, Lago p. 9; Vieste p. 7-9-10-11-12-13; **Z Zapponeta** p. 21.

#### **Photo Credits**

Antonio Caggiano: bike tourism reporting and covers

Acidi Colori Manduria / Aldo Pavan Bovino / Andrea Ruggieri Pane di Altamura / Biagio Mastrangelo Putignano / Carlo Elmiro Bevilacqua La notte della Taranta / Daniele Coricciati Mola di Bari / Ekaterina Fedotova Fior di latte - Gioia del Colle / Franco Cappellari / Faraglioni di Sant'Andrea, Torre Lapillo, Castel del Monte / Carlos Solito La Focara di Novoli, Porto Cesareo, Brindisi - Castello Svevo, Vieste - Pizzomunno / Giorgia Esposito Ceramiche di Grottaglie / Giovanni Pugliese Le 100 Masserie / Guglielmi Hell in the cave - Grotte di Castellana / Helmut Berta Nardò / Leonardo D'Angelo Il Castello di Otranto, Gallipoli, Capitolo / Massimo Benvenuto Manfredonia / Mirabilia Sistemi Parco Archeologico Egnazia, Trani / Peppe Allegretta Maruggio Campomarino / f.lli Tartaglione Uva Primitivo - Gioia del Colle / Paolo Partipilo Basilica Santa Maria Maggiore di Siponto / Pasquale Gatta Santuario San Michele Arcangelo - Monte Sant'Angelo / Sara Ferraro San Giovanni Rotondo - Basilica / Vanda Biffani Saline Margherita di Savoia, Foresta Umbra / Vittorio Giannella Basilica Santa Croce - Lecce, San Pietro in Bevagna Foce del Fiume Chidro / WildRatFilm Biccari-Monte Cornacchia.

# We would like to thank the following for their generous contribution to making this guide:

Apulia Bike Tours - Cicloturismo in Puglia / San Vito dei Normanni cicloturismoinpuglia.it / info@cicloturismoinpuglia.it / mobile+39 0831 1721226

Ciclomurgia - 4 cycling and trek / Trani ciclomurgia.com / info@ciclomurgia.com / mobile +39 338 9881731

Madera Bike / Ostuni maderabike.com / info@maderabike.com / mobile+39 327 578 5185

Puglia Cycle Tours / Putignano pugliacycletours.com / mobile +39 328 477 2837

Salento Bici Tour / Lecce salentobici@gmail.com / mobile +39 392 114 4073

Editorial and graphic coordination by **Pugliapromozione**Research and texts by **DOCUS.SAS** e **Antonio Caggiano**Italian-English translation by **Parole SAS di Alessandra Angelini** 

©Copyright PUGLIAPROMOZIONE – Edition 2019




86 87

NOTES	NOTES
	,
	 ••••
	,
	***************************************

NOTES	NO	TES
		•••••
		•••••
		••••••
		•••••
		••••••••
		••••••
		••••••
		••••••
		••••••

NOTES	NC	OTES
		••••••
		••••••
		••••••
		••••••
		••••••
		••••••
		••••••
		•••••••
		••••••
		••••••

NOTES



PUNTA PALASCÌA LIGHTHOUSE - OTRANTO Bike to Italy's easternmost tip, while taking in all the breathtaking scenarios along 800-km of coastline.













Keep traveling on:









